












- 2 cents per gallon discount for Senior Citizens (55+), Veterans, Policemen, Fire Fighters
- Customer Loyalty Program—Up to 10 cents off per gallon Budget Plan Available
- Sign up now for Auto Delivery 5 cents off per gallon (1st)

The Most Competitive Prices on Home Heating Oil in the Area!

www.premierenergyct.com 860-693-6481

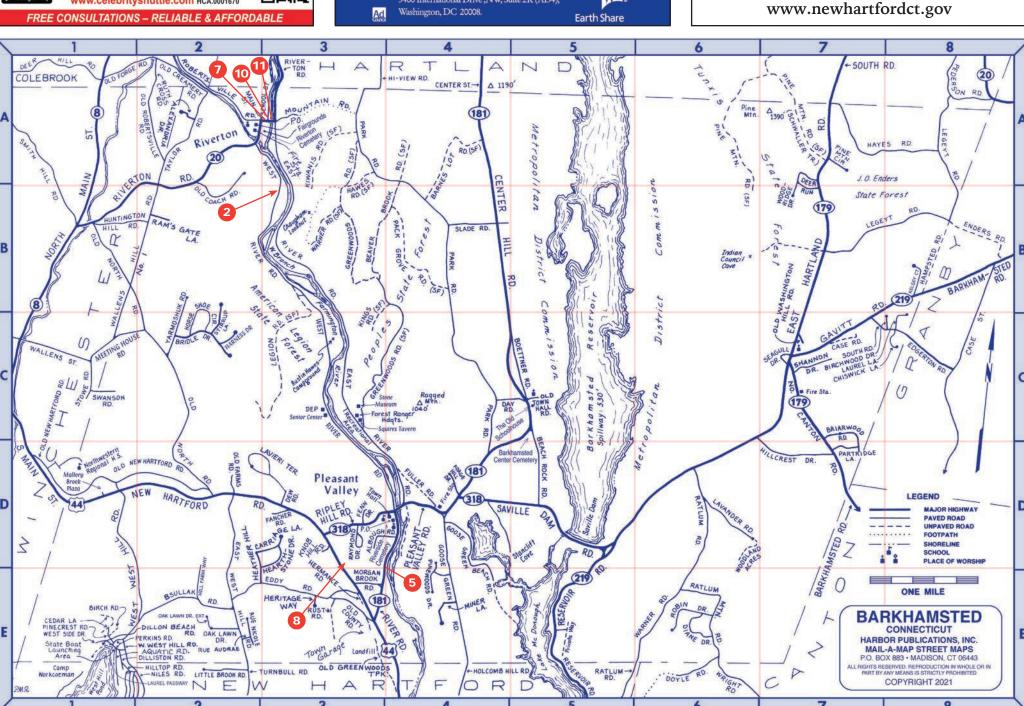














www.mailamap.com • www.mailamap.com

219

Aquatic Rd

E2



Green woods

Industrial

CARTER ST.

44



park

- MEADOW

Route U.S. 44

D1-E4

For All Your Printing Needs
Color Offset Printing • Graphic Design • Mailing Service Color Offset Printing • Graphic Design • Mailing Service **Goulet Printery** Mailing experts—printing 860-379-0793 addressing, communicat-115 New Hartford Rd. ng with the post office—for your next fundraiser, invitation, www.gouletprinting.com

Riverton General Store

2 Main Street

Riverton, CT 06065

(860) 379-0811

Open Daily

at 6:00 am

P.O. 48

A Handcrafted Chocolates, Fudge, Confections Six Spoons Chocolatier 141 Main Street • New Hartford, CT Edward E. Jones & Sons, Inc.

WELDING SUPPLIES & EQUIPMENT SALES, SERVICE & REPAIR • STEEL & ALUMINUM **INDUSTRIAL GASES** (860) 379-2389 5 ROUTE 181, PLEASANT VALLEY, CT 06063

NEW HARTFORD FACTS & FIGURES

Location: In northwest Connecticut on the watershed of the upper Farmington River.

Area: 38.3 square miles. **Population:** 6,656 (est. 2019). Government: Selectmen, Town Meeting, Board of Finance, Town Hall (B5).

Town Website: www.newhartfordct.gov

Public Safety: Resident State Trooper, Police Officers; Volunteer Fire Department-four fire stations (B4, B6, E3, B6) Health Services: Foothills Visiting Nurse and Home Care, Inc. (379-8561).

Schools: Three elementary (B6, D3, E4); Jr. High and High School (Northwestern Regional – Regional School District No. 7 - Winsted)

Libraries: Licia and Mason Beekley Community Library Inc. (B5), Bakerville (D3).

Places of Worship: Congregational (B5); Episcopal (B6); Bible (D4); Baptist (E2); Lutheran (A6); Methodist (D3) Roman Catholic (B5); Buddhist Temple (D2).

Principal Commerce: Agriculture, light manufacturing recreation and antique shops

Greenwoods Industrial Park (A6)

Hurley Business Park (A5)

Adult Libations: Wineries (C4, E2), Brewery (B6) Brodie Park (A3) swimming, boating, tennis, hiking, fishing, picnic area, playground, cross-country skiing, skate

boarding, basketball. Brown's Corner Recreation Area (E5) baseball field, picnic area, playground, soccer, basketball, football.

Callahan Park (B6) tennis, playground, picnic area, fishing, basketball. The Farmington River is a Federal Wild & Scenic River

and offers trophy trout fishing, including a Trout Man agement area with a year-round season, plus tubing, kayaking and canoeing. Public access road (C6).

Nepaug State Forest (1,198 acres) is traversed from north to south by the Tunxis Trail (A7-F5), one of the blue blazed hiking trails maintained by the Connecticut Forest & Parks Association.

West Hill Pond (A3-B3) Trophy trout lake, 261 acres of summer fun.

Ski Area (A7).

Early History: Established by Hartford settlers in 1733, New Hartford spans the Nepaug and Farmington Rivers. The abundance of water power led to the development of a healthy manufacturing community supported by rail transportation and commercial enterprises. Colonies of artists, writers and musicians called New Hartford home in the late nineteenth century, attracted by the countryside and proximity to metropolitan centers. Today, these strands of industry, agriculture and art remain present as New Hartford strives to be "A Town for All Seasons". Post Offices: New Hartford (B5) 06057. Pine Meadow (B6)

BARKHAMSTED STREET INDEX

CENTER OF NEW HARTFORD

Callahan Park

MAIN ST.

1/4 MILE

Albough Rd	D3-D4	State Forest Roads are indicated by the letters "(SF)" following the name,						Rue Audrae	E2
Alexandria Dr	A2							Rue Nicole	E2
		both on the map and in the index. These roads are closed at night.						Rust Rd	E3
Barnes Lot Rd (SF) A4-B4		Eddy Rd	E2-E3	Knob Hill Rd	D3	Pack Grove Rd (S	F) B4		
Beach Rock Rd	D5	Fancher Rd	D3	Laurel La	C7	Park Rd	A3-D4	Saville Dam Rd	D4-D5
Beaver Brook Rd (SF)		Fenn Dr	D3	Laurel Passway	E1	Partridge La	C7	School St	А3
	A4-B3	Forge Hill Dr	D4	Lavander Rd	D6	Perkins Rd	E1	Seagull Dr	C7
Birch Rd	E1	Fuller Rd	D4	Lavieri Ter	D3	Pinecrest Rd	E1	Shannon Dr	C7
Birchwood Dr	C8			LeGeyt Rd	A8-B7	Pine Mountain Cir	A7	Slade Rd	B4
Boettner Rd	C5	Gavitt Rd	B8-C7	Legion Rd (SF)	B3-C3	Pine Mountain Rd (SF)		South Rd	C7-C8
Briarwood Rd	C7	Goose Green Rd	D4-E4				A6-A7	Stirrup La	C2
Bridle Dr	C2	Goose Green Be	ach Rd	Main St	А3	Pinewoods Dr	E4	Swanson Rd	C1
Bsullak Rd	E2		D4-E5	Meeting House Ro	d C1-C2	Pleasant Valley Ro	d D4		
		Greenwoods Rd	(SF)	Miner La	E4			Taylor Rd	A2
Carriage La	D3		A3-C3	Morgan Brook Rd	E3	Ram's Gate La	B2		
Case Rd	C7			Mountain Rd	АЗ	Ratlum Rd	D6-E6	Wallens Hill Rd #	1 B2-C1
Cedar La	E1	Hampsted Rd	B8			*Ratlum Rd	E5	Warner Rd	E6
Center Hill Rd	A4-D4	Harness Dr	C2	New Hartford Rd	D1-E4	Ratlum Mountain F	Rd E6	Warner Rd (SF)	В3
Chiswick La	C8	Hawes Rd (SF)	A3-B3	North Canton Rd	C7-D7	Raymond Dr	D3	W River Rd	A2-D4
		Hayes Rd	A7-A8			Reservoir Rd	D5-E5	W West Hill Rd	D1-E1
Day Rd	C4-C5	Hearthstone Dr	E3	Oak Lawn Dr	E2	Ripley Hill Rd	D3	Westhill Rd	E2
Deer Run	A7-B7	Heather Hill	D3-E3	Old Coach Rd	A2-B2	River Rd	D4-E3	West Side Dr	E1
Dew Rd	D3	Heritage Way	E3	Old County Rd	E3	Riverton Rd	A2-B1	Woodland Acres	D6
Diane Dr	E6	Hermance Rd	E3	Old Farms Rd	D2	Robertsville Rd	A2	Woodridge Dr	В7
Dilliston Rd	E1	Hillcrest Dr	D7	Old Greenwoods	Tpk E3	Robin Dr	E6	0	
Dillon Beach Rd	E1	Hill Farm Way	D2-E2	Old New Hartford Rd		Route Conn 8	A1-C1	Yarmoshuk Rd	B2-C2
Doyle Rd	E6	Horse Shoe Cir	C2		D1-D2	Route Conn 20	A2-B1		
• -	_			Old North Rd	B1-D2	Route Conn 179	A7-D7	* New Hartford	
E River Rd	A3-D4	Kelsey Ct	В8	Old Town Hall Rd	C5	Route Conn 181	A4-E3		
E West Hill Rd	D2-E2	Kings Rd (SF)	B4-C3	Old Washington Hill Rd		Route Conn 219	B8-E5	SHOPPING CENTER	
East Hartland Rd		Kiwanis Rd (SF)	АЗ	-	C7	Route Conn 318	D3-D5	Mallory Brook Pla	
East Harriana Ha		` '						manory brook r la	

BARKHAMSTED FACTS & FIGURES

Location: In northwest Connecticut in the watershed of the upper Farmington River.

Area: 39.0 square miles. **Population:** 3,799 (est. 2020). Government: Selectmen, Town Meeting, Board of Finance. Public Safety: Resident State Trooper, State Police; three volunteer fire companies: Barkhamsted East (C7), Pleasant Valley (D4),

Riverton (A2); Volunteer Ambulance Service. **Health Services:** Foothills Visiting Nurse and Home Care, Inc.

Schools: Barkhamsted Elementary (D3), Northwestern Regional High School, Regional School District No. 7 (D1). Places of Worship: Congregational (A2, C5); Methodist (C7, D4), Lutheran

Community: Town Hall (D4); Town Garage (E3); Landfill (E3);

Fairgrounds, Riverton (A2); Senior Center (C3). Historical: The Old Schoolhouse (C5); Chaugham Lookout (B3); Indian Council Cave (B6); Squires Tavern (C3).

Principal Industries: Manufacture of chairs and other specialties, precision machining.

Recreation: Stanclift Cove Recreation Area (D4) swimming for residents of State Boat Launching Area (E1) on West Hill Pond. American Legion State Forest (782 acres) and

Peoples State Forest (2,954 acres) lie on opposite sides of the West Branch of the Farmington River. They provide opportunities for picnicking, camping, canoeing and fishing. Some trails are used for cross-country skiing.

Tunxis State Forest (8,141 acres) lies in both Barkhamsted and Hartland. The Tunxis Trail, one of the blue-blazed trails maintained by the Connecticut Forest & Parks Association runs the length of the forest. The Forest Service road to Pine Mountain (A7) is used in winter for cross-country skiing.

Lake McDonough (E5) owned and operated by the Water Bureau of the Metropolitan District for stream control, provides opportunity for fishing, boating, picnicking and swimming.

History: This area was part of the land Windsor acquired for settlement, which began in 1746. The town, incorporated in 1779, was named for Berkhamsted in the English County of Hertford. Lambert Hitchcock started to make chair parts in 1818. The village around the factory was called Hitchcockville. In 1866

Post Offices: Pleasant Valley (D4) 06063, Riverton (A2) 06065. Barkhamsted and New Hartford & general public by seasonal permit.

the name was changed to Riverton



FUEL OIL



- 2 cents per gallon discount for Senior Citizens (55+), Veterans, Policemen, Fire Fighters
- Customer Loyalty Program—Up to 10 cents off per gallon Budget Plan Available
- Sign up now for Auto Delivery 5 cents off per gallon (1st)

The Most Competitive Prices on Home Heating Oil in the Area!

www.premierenergyct.com 860-693-6481



BUSINESS DIRECTORY

Madison, Connecticut 06443

www.harborpromotions.com

phone (203) 245-8009 • fax (203) 245-7645

Baking Company

Orchard Hill Baking—1 Riverton Rd., Riverton 860-379-3727

Chair Manufacturers

Hitchcock Chair Company—2 School St., Riverton 860-738-9958

Six Spoons Chocolatier-141 Main St., New Hartford 860-238-7505

Premier Energy—140 Powder Mill Rd., Canton 860-693-6481

Riverton General Store—2 Main St., Riverton 860-379-0811

Celebrity Shuttle—97 East Main St., Meriden 877-552-2353

Birch Lane Ice Co. — 107 Main St., New Hartford

860-693-4022

Goulet Printery—115 New Hartford Rd., Barkhamsted

860-379-0793

Michel Angelo's Pizzeria—256 Main St., New Hartford

860-738-8585 Self Storage

New Hartford Self Storage—283 Main St., New Hartford

860-238-4080

Make a difference,

Haz la diferencia,

become a foster parent.

sea un padre de crianza.

™ctfosteradopt.com

1-888-KID-HERO

Septic Service

Russ's Septic Service—Riverton 860-379-7488

Welding Sales and Service

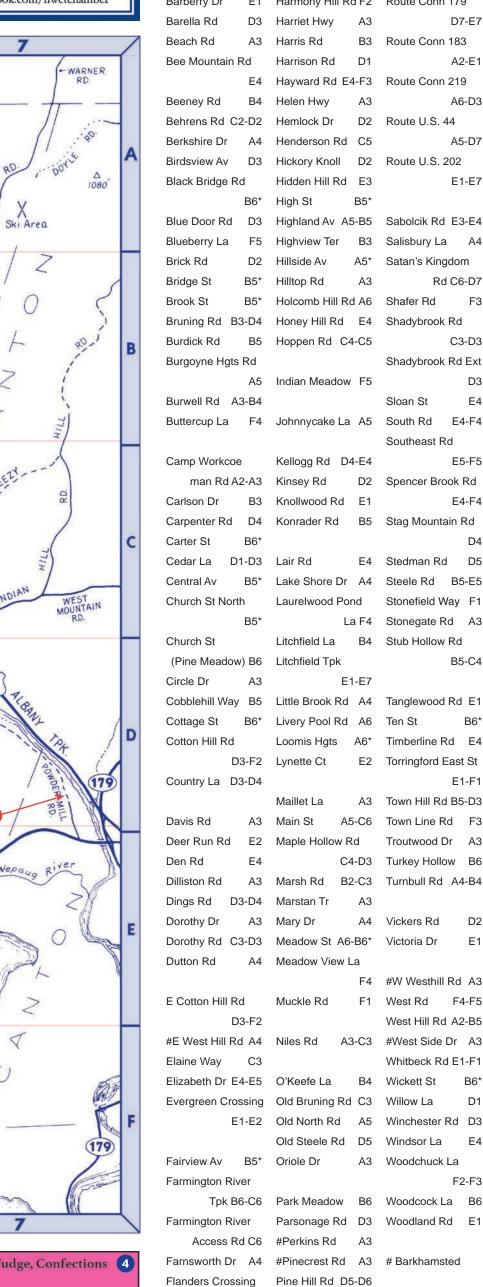
Edward E. Jones & Sons, Inc.—57 River Rd., Pleasant Valley 860-379-2389

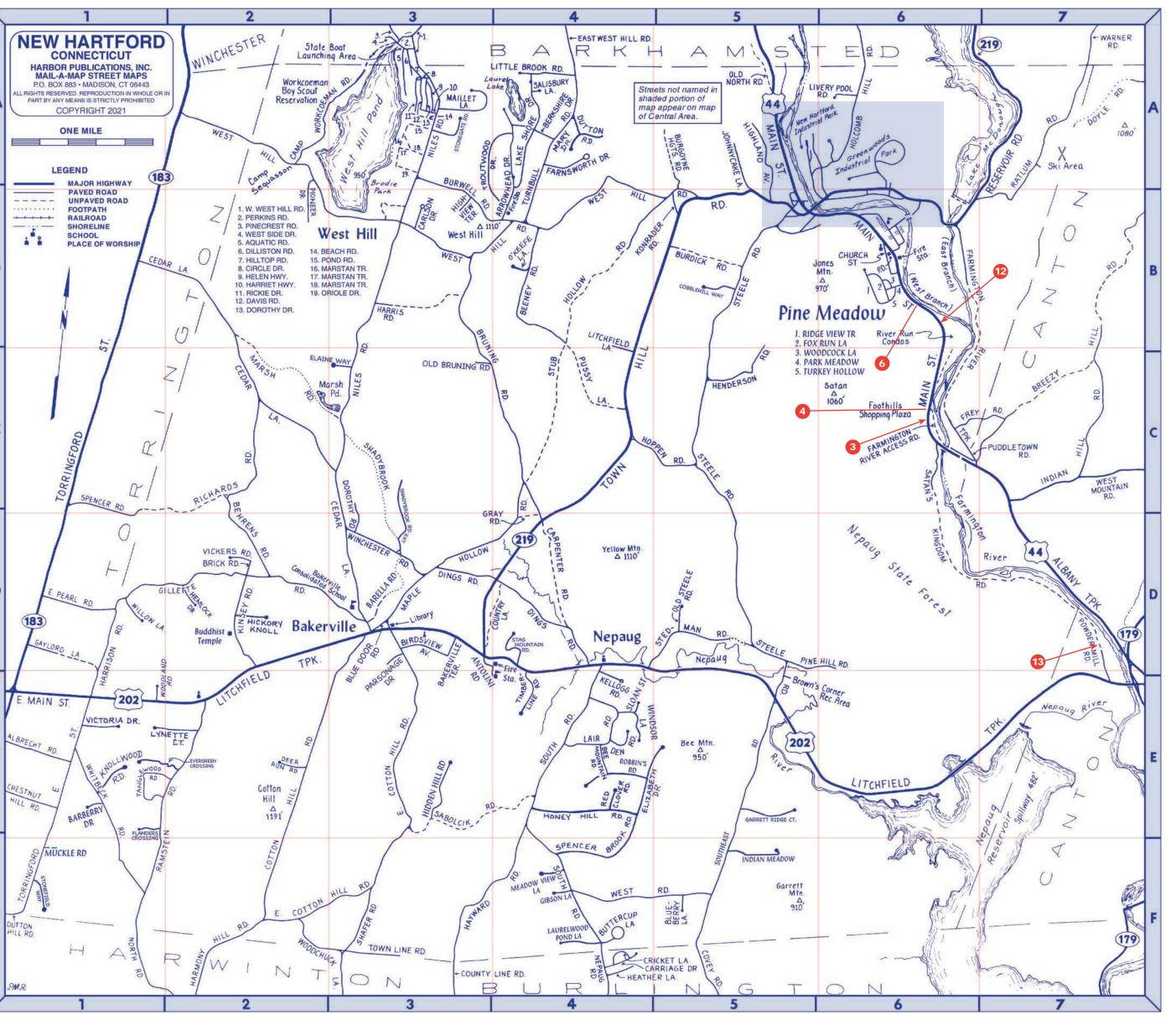


NEW HARTFORD SELF STORAGE • 100% Climate-Controlled Self Storage Heated Indoor Car, Boat & RV Storage 283 Main Street New Hartford, CT 06057 860-238-4080 **Authorized** Gina DeMarco, Facility Manager **U-Haul Dealer** ewhartfordstorage@gmail.com NewHartfordSelfStorage.com











Color Offset Printing • Graphic Design • Mailing Service **Goulet Printery** 860-379-0793 fax 860-379-9714 www.gouletprinting.com sales@gouletprinting.con





NEW HARTFORD STREET INDEX A street with an asterisk following the grid designation is named only on the enlarged map of the Center of New Hartford Gillette Rd D1-D3 Red Clover Rd E4 Greenwoods Rd Beach Rd Route U.S. 44 Black Bridge Re Highland Av A5-B5 Bridge St Honey Hill Rd E4 Burdick Rd Burgoyne Hgts Rd Indian Meadow F5 Johnnycake La A5 Kellogg Rd D4-E4 Spencer Brook Rd Church St North Cotton Hill Rd Country La D3-D4

> F4 #W Westhill Rd A3 F1 West Rd F4-F5

Old Steele Rd D5 Windsor La E4

Parsonage Rd D3 Woodland Rd E1

Tpk B6-C6 Park Meadow B6 Woodcock La B6

Pine Hill Rd D5-D6

Prospect St A5-B6*

E1 Pioneer Dr

Pussy La

Garrett Ridge Ct E5 Ramstein Rd E2-F1

Gibson La F4 Ratlum Rd A7-B6

Fox Run La B6 Pond Rd

A3 Woodchuck La

A3 Foothills Plaza C6

West Hill Rd A2-B5

Muckle Rd